#### **APPENDIX E**

PUBLIC INVOLVEMENT PROCESS:
AN ASSESSMENT OF THE
2040 LONG RANGE TRANSPORTATION PLAN

#### **TABLE OF CONTENTS**

<b>SECTIO</b>	N	<u>PAGE</u>
TABLE (	OF CONT	E-i
LIST OF	TABLES	, ILLUSTRATIONS & MAPSE - ii
1	INTROE	DUCTIONE - 1
2	PARTNI	ERS IN THE PUBLIC PLANNING PROCESSE - 2
3	THE PLA 3.1 3.2	ANNING PROCESS E - 6 Planning Elements E - 6 Inclusiveness E - 7
4	OUTREA 4.1 4.2 4.3 4.4	ACH & INVOLVEMENT PROCESS E - 9 Transportation Coordinating Committee E - 9 Transportation Advisory Committee E - 9 Citizens Advisory Committee E - 10 Outreach Efforts with Other Interested Parties E - 10
5	PUBLIC	INVOLVEMENT PROCESS SUMMATION E - 22
ADDEN Addend	dum 1	Comments Received E - 23 Legal Notices E - 26

#### LIST OF TABLES, ILLUSTRATIONS & MAPS

<u>TABLES</u>		<u>PAGE</u>
Table E-1	Political Subdivisions Involved in the Long Range Transportation Planning	
	Process by Demographics, Accessibility & Participation	E - 5
Table E-2	Neighborhood Associations Involvement in the Long Range Transportation	
	Planning Process by Demographics, Accessibility & Participation	E - 12
Table E-3	Public Participation Census Tracts & Concentrated Targeted Populations	E - 13
ILLUSTRATION	<u>s</u>	
Illustration E-1	LACRPC Tiered Structure	E - 3
Illustration E-2	Transportation Planning Process	E - 3
Illustration E-3	2040 LRTP 11-Month Public Involvement Process	E - 7
Illustration E-4	2040 LRTP Detailed Public Involvement Process	E - 8
MAPS		
Map E-1	MPO Planning Area	E - 4
Map E-2	2040 Long Range Transportation Plan Public Involvement	
	in Lima Urbanized Area	E - 14
Map E-3	Public Involvement in Allen County Planning Area by Census Tract	E - 15
Map E-4	2040 Long Range Transportation Plan Public Involvement	
	by Minority Population	E - 16
Map E-5	2040 Long Range Transportation Plan Public Involvement	
	by Poverty Status	E - 17
Map E-6	2040 Long Range Transportation Plan Public Involvement	
	by Elderly Population	E - 18
Map E-7	2040 Long Range Transportation Plan Public Involvement	
	by Mobility Limited Population	E - 19
Map E-8	2040 Long Range Transportation Plan Public Involvement	
	by Vehicle Availability	E - 20
Map E-9	Neighborhood Associations Involved	
	in the Planning Process	E - 21

### SECTION 1 INTRODUCTION

Consistent with the policies of the Federal Highway Administration (FHWA), the Federal Transit Administration (FTA), and the Ohio Department of Transportation (ODOT), as well as to support proactive public involvement, the Lima-Allen County Regional Planning Commission (LACRPC) as the Metropolitan Planning Organization (MPO) for the Lima Urbanized Area and the Lima-Allen County Regional Transit Authority (ACRTA), as the public transportation provider in Allen County, were required to develop effective public involvement processes tailored to the local community. The standards for the proactive public involvement process included: (1) early and continuous involvement; (2) reasonable public availability of technical and other information; (3) collaborative input on alternatives, evaluation criteria, and mitigation needs; (4) open public meetings where matters related to Federal Aid Highway and transit programs are being considered; and (5) open access to the decision-making process prior to closure.

To meet the Federal mandate, an effective public involvement process was developed to provide for an open exchange of information and ideas between the public and transportation decision makers. The overall objective of the LACRPC and the ACRTA public involvement process was a proactive and informative process achieved through timely public notice, full public access to information and key decisions, as well as opportunities for early and continuing involvement (23 CFR 450.212(a) and 450.316(b)(1)). The public involvement process attempted to provide mechanisms to solicit public comments/ideas as well as identify circumstances and impacts which may not have been known or anticipated, to build wider support among those stakeholders where transportation-related investments might impact their communities

The enhanced focus on public involvement required by federal legislation and the need for more proactive outreach understandably necessitated an extensive outreach approach. The public involvement process was an integral part of the MPO's planning activities and its ability to adequately address current/future problems, as well as potential alternatives and solutions which were fundamental to the 2040 Long Range Transportation Plan Update.

MAP-21 specifically required each MPO to adopt a public participation plan to guide the planning process as well as to ensure that various segments of the public and the transportation industry be given the opportunity to participate. The FAST Act reinforced the public participation objectives of MAP-21, requiring MPOs to increase opportunities for citizen involvement, especially the traditionally underserved. Those required to be included were "citizens, affected public agencies, representatives of transportation agency employees, other affected employee representatives, private providers of transportation, and other interested parties" (e.g., 23 U.S.C. 134(h)). The FHWA and FTA define the public broadly as including all individuals or groups who are potentially affected by transportation decisions. This includes anyone who resides in, has interest in, or does business in a given area which may be affected by local transportation decisions. The public includes both individuals and organized groups. In addition, similar opportunities should be extended for the participation of all private and public providers of transportation services including, but not limited to, the trucking and rail freight industries, rail passenger industry, taxi operators, and all conventional and unconventional transit service operators. Finally, those persons traditionally under-served by existing transportation systems, such as low-income or minority households and the elderly, need to be explicitly encouraged to participate in the public involvement process.

The remainder of this Appendix is offered to document the extent to which the LACRPC and the ACRTA involved the public in the development, publication, and adoption of the 2040 Long Range Transportation Plan Update.

### SECTION 2 PARTNERS IN THE PUBLIC PLANNING PROCESS

The LACRPC and the ACRTA actively identified local transportation stakeholders and solicited partners in the preparation of the 2040 Long Range Transportation Plan Update. The LACRPC and the ACRTA necessarily utilized the MPO's broad based membership and committee structure to provide the technical reviews and public input necessary to develop local transportation policies and the resulting projects of the 2040 Long Range Transportation Plan Update. The MPO, housed within the LACRPC, is a volunteer organization comprised of county, city, village, and township representatives. These representatives in turn serve on the various committees that assist the MPO staff in developing short and long-range transportation plans, policies, and documents. Illustrations E-1 and E-2 depicts the tiered structure of the LACRPC, on which the ACRTA relies and serves.

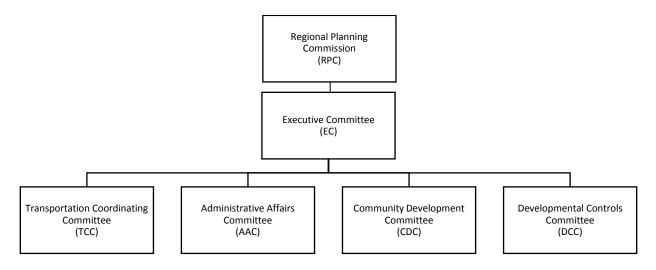
Map E-1 and Table E-1 are provided to identify and document the various political entities involved in the transportation planning process. In addition to the demographic indices provided by political subdivision, each community's accessibility to public transportation services is documented to provide insights as to their level of involvement/interest in transit planning. With respect to Table E-1, project development reflects two distinct planning phases. Project identification is separated from project selection which is based on the existing voting representation of the transportation policy committee. Of note, the Village of Cridersville did not participate in the planning process. Although eligible, the Village rebuffed offers of membership in the MPO. Of note the City of Delphos and the Village of Bluffton, both partially located in adjacent counties, have been actively involved in the planning process with representation on the Agency's internal committee structure.

In addition to the delegates of the local political subdivisions assigned to the MPO, as required by MAP-21 various traditional and non-traditional partners were identified and incorporated into the planning process. The Transit Authority is a mandated partner actively involved in the planning process; its representatives serve on four internal committees. Representatives of ODOT also serve on multiple committees with voting privileges on the technical and policy committees, TAC and TCC respectively; the FHWA is also a TAC member. Representatives of the Lima Area Chamber of Commerce and the Allen Economic Development Group (AEDG) were involved in the review and discussion of planned projects whether committed or recommended. Local hospitals, Allen County Public Health department, United Way and the local Community Action Commission participated in the planning process as well. The Lima Allen County Neighborhoods in Progress (LACNIP), a not-for-profit association of neighborhoods located in the Lima Urbanized Area, proved valuable in identifying and informing neighborhood organizations and their residents of the transportation planning process and its importance to their respective communities. As a result, various neighborhood organizations became actively involved during the public planning process, holding neighborhood meetings during which the planning document was actively reviewed and discussed. The Allen County Airport Authority and representatives of area cartage and freight concerns were also recognized and assimilated into the planning process. Local social service agencies, who provide paratransit services were integrated into the planning process.

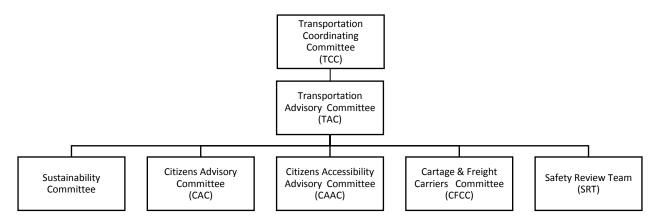
Information about the 2040 LRTP Update and the associated public meetings was disseminated in various ways. Local media were invited to the various LACRPC committee meetings and regularly provided extensive coverage of local transportation issues, including the capital improvement schedules and services, as well as roadway, intersection, and bridge deficiencies. The ACRTA made a copy of the Draft Plan available to transit users to secure comments about inter- and intra-urban public transit. In addition, the Plan was available during the nine (9) days of the Allen County Fair, providing about 210,000 Fair attendees an opportunity to review and comment on the Plan. Copies of the DRAFT 2040 Transportation Plan were available at the Lima Public Library, the offices of the Allen County

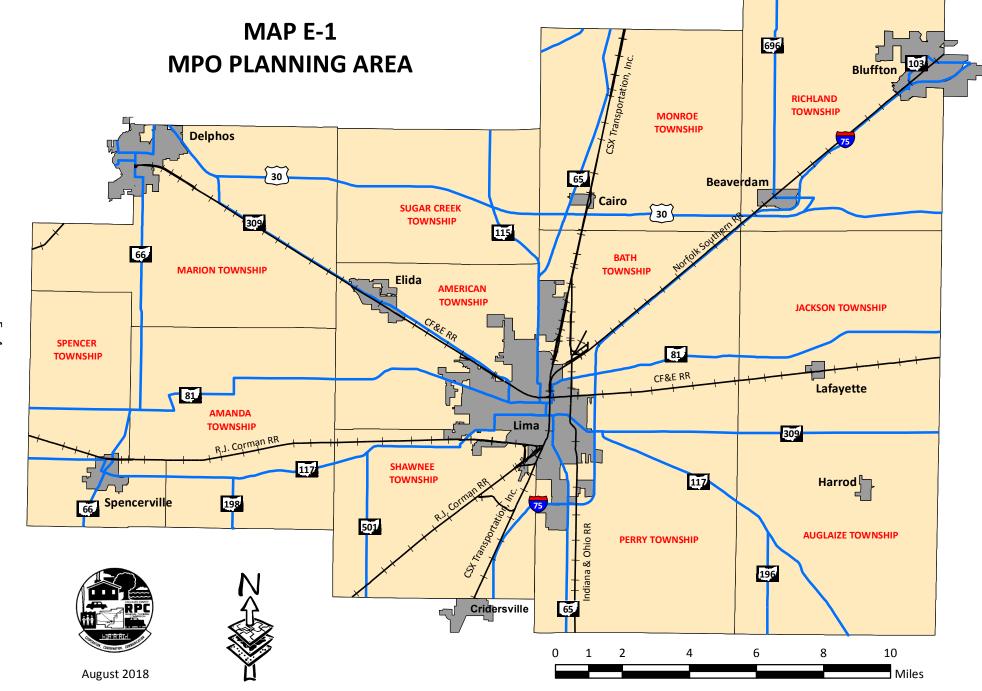
Commissioners and the LACRPC during normal business hours. The availability of the Plan was advertised on the web at: http://www.lacrpc.com/about-us/whats-new.

### ILLUSTRATION E-1 LACRPC TIERED STRUCTURE



### ILLUSTRATION E-2 TRANSPORTATION PLANNING PROCESS





## TABLE E-1 POLITICAL SUBDIVISIONS INVOLVED IN THE LONG RANGE TRANSPORTATION PLANNING PROCESS BY DEMOGRAPHICS, ACCESSIBILITY & PARTICIPATION

			Demographics			Transit Ad	cessibility	Participation In						
Political Subdivision	Total Population	Total Minority	Total Elderly	Poverty	Total Mobility Impaired	Demand Response Accessibility	Fixed Route Accessibility	Land Use Planning			Project elopment Selection			
Allen County	104,664	17,415 (16.6%)	16,636 (15.9%)	16,228 (16.1%)	7,366 (7.7%)	77,547	57,158	✓	✓	✓	✓			
City of Delphos (Part)	3,952	253 (6.4%)	725 (18.3%)	431 (11.2%)	299 (8.4%)	6,820	3,387	<b>√</b>	✓	✓	✓			
City of Lima	37,836	12,430 (32.9%)	4,228 (11.2%)	9,992 (28.5%)	3,005 (9.1%)	38,771	38,771	✓	✓	<b>√</b>	✓			
Village of Beaverdam	466	4 (0.9%)	61 (13.1%)	68 (14.6%)	26 (6.5%)	0	0	✓	✓	<b>✓</b>				
Village of Bluffton (Part)	4,279	196 (4.6%)	896 (20.9%)	236 (6.1%)	242 (6.1%)	0	0	✓	✓	<b>✓</b>	✓			
Village of Cairo	470	7 (1.5%)	96 (20.4%)	46 (10.0%)	67 (15.1%)	0	0	✓	✓	<b>✓</b>				
Village of Elida	1,935	142 (7.3%)	246 (12.7%)	35 (1.8%)	73 (4.0%)	1,905	1,905	✓	✓	✓				
Village of Harrod	425	11 (2.6%)	47 (11.1%)	76 (17.9%)	13 (3.3%)	0	0	✓		✓				
Village of Lafayette	384	0 (0.0%)	56 (14.6%)	65 (17.2%)	33 (8.8%)	0	0	✓		<b>✓</b>				
Village of Spencerville	2,339	71 (3.0%)	341 (14.6%)	557 (24.4%)	169 (8.2%)	2,223	0	✓	✓	<b>✓</b>				
Amanda Township	1,833	94 (5.1%)	295 (16.1%)	100 (5.5%)	99 (5.5%)	0	0	✓	✓	<b>✓</b>				
American Township	12,268	1,618 (13.2%)	2,756 (22.5%)	1,291 (10.7%)	937 (8.1%)	12,476	6,225	✓	✓	<b>✓</b>	✓			
Auglaize Township	2,300	132 (5.7%)	269 (11.7%)	215 (9.4%)	96 (4.4%)	0	0	✓	✓	<b>✓</b>				
Bath Township	9,616	768 (8.0%)	1,667 (17.3%)	1,171 (12.4%)	528 (5.8%)	9,725	7,449	✓	✓	✓	✓			
Jackson Township	2,589	12 (0.5%)	491 (19.0%)	176 (6.9%)	141 (5.7%)	0	0	✓	✓	✓				
Marion Township	2,854	144 (5.0%)	463 (16.2%)	130 (4.6%)	129 (4.8%)	1,697	0	<b>√</b>	✓	✓				
Monroe Township	1,937	8 (0.4%)	257 (13.3%)	184 (9.5%)	158 (8.6%)	0	0			✓				
Perry Township	3,446	200 (5.8%)	664 (19.3%)	281 (8.3%)	377 (11.6%)	3,531	1,129	<b>√</b>	✓	✓	<b>√</b>			
Richland Township	1,548	13 (0.8%)	301 (19.4%)	79 (5.4%)	107 (7.5%)	0	0	✓		✓				
Shawnee Township	12,243	1,271 (10.4%)	2,438 (19.9%)	996 (8.2%)	799 (6.9%)	3,826	90	<b>√</b>	<b>√</b>	<b>√</b>	<b>√</b>			
Spencer Township	699	41 (5.9%)	128 (18.3%)	37 (5.3%)	36 (5.3%)	0	0	<b>√</b>						
Sugar Creek Township	1,245	0 (0.0%)	211 (16.9%)	62 (5.0%)	32 (2.8%)	7	0	<b>✓</b>	<b>√</b>	✓				
Total	104,664	17,415 (16.6%)	16,636 (15.9%)	16,228 (16.1%)	7,366 (7.7%)	77,547	62,343	21	17	21	8			

### SECTION 3 THE PLANNING PROCESS

The MPO initiated the Transportation Plan Update with two separate modal studies. The first, an Active Transportation Plan (ATP) that was adopted by the MPO in November 2017. The document provided the modal crashes, usage, network, concepts, and policies to help define, identify and prioritize investments in policies, programs and projects. The Allen County ATP works to supplement the 2040 Transportation Plan Update with specific policies, programs and projects targeting bicycle and pedestrian modes. A second modal element was addressed in the Regional Public Transportation & Human Service Transportation Plan. The Plan adopted by the MPO and the Lima Allen County Regional Transit Authority in December 2017 documents the size of the transportation-dependent populations and provides current data on the various non-traditional modes of transportation present within the region. The report documents the concerns and needs of the transportationally disadvantaged groups, and includes an overview of possible services with both general and specific recommendations for future implementation. Collectively, the findings and recommendations of these two Plans allowed the MPO and community stakeholders to reflect on the needs of community before addressing the more traditional highway-oriented transportation plan. Both Plans should be considered supporting modal elements of the 2040 Transportation Plan Update.

The more traditional "highway plan" started with corridor levels of service (LOS) analyzed and intersection LOS performed to document existing operational conditions in the summer and fall of 2016. Crash analyses were drafted in the fall and finalized in the winter of 2017. The results of computer modeling were used to support existing and future capacity constraints, and air quality conformity determinations – all conducted by ODOT and finalized in the spring of 2018. Internal committees were engaged in the plan development process beginning in the fall of 2017, with traffic volumes and traffic flow. Land use and population projections followed. Later crash and level of service data were collated; and, finally traffic projections and LOS projections were developed. The Plan experienced numerous early drafts as a result of input and debate about the goals, objectives, and various strategies to realize said goals. The final Draft Plan was released to the general public in August 2018. Two (2) public meetings were held in August 2018 as advertised in the legal section of all area newspapers including: The Lima News, The Delphos Herald, The Journal News, and Bluffton News. The MPO supported its public comment period as established by the MPOs adopted Public Involvement Plan/Policy. The 2040 Long Range Transportation Plan Update was adopted and forwarded to ODOT in August 2018 after a deliberate and extensive public involvement process. Illustrations E-3 and E-4 identifies the structure of the planning process and defines the timeline over which the plan was developed as well as the extent of local partner involvement.

#### 3.1 Planning Elements

As stated earlier, the LACRPC and the ACRTA undertook various steps necessary to complete the planning process. Principal components within the process included: (1) the identification of stakeholders including traditional and non-traditional partners: (2) data collection activities; (3) operational studies of the transportation system; (4) computer modeling of the transportation system, (5) public surveys of needed improvements, (6) an analyses of identified projects; (7) effective and productive public educational outreach efforts; (8) analyses of options and alternatives; and finally (9) Plan adoption. The process spanned approximately 10 months and required the participation and cooperation of various state and local partners. Over that period, stakeholders were identified, queried, polled, and solicited for input and support in the development of the 2040 Transportation Plan Update. The MPO sought continuing and cooperative communications among Plan participants, building the public involvement process on a series of information-based public forums, including focus groups and public meetings with local stakeholders.

	204	0 LRTP 1	-	LLUSTRA		E-3 OLVEME	ENT PRO	OCESS						
Frank	2017 2018 Event													
Event	ОСТ	NOV	DEC	JAN	FEB	MAR	APR	MAY	JUN	JUL	AUG			
CAC Meetings														
TAC Meetings														
TCC Meetings														
DCC Meetings														
CDC Meetings														
M&FC Meetings														
CAAC Meetings														
EC Meetings														
Focus Group Meetings	5	2	11	1	7	1	6	2	7	11	3			
Public Meetings				3	5	1		1			15			
Media Coverage														
Open House														
Project Solicitation														
Newsletters														
Public Comment Period														
Submit to ODOT/FHWA		_						_						

#### 3.2 Inclusiveness

The LACRPC and ACRTA identified the transportationally disadvantaged groups early in the planning process and developed listings of organized groups, including those persons with disabilities, minority community groups, as well as ethnic groups and organizations typically considered to be underserved. To address the needs of these groups the MPO and ACRTA assessed the extent to which such local groups have been neglected or underserved, the current and future transportation needs of these groups, as well as opportunities to engage them in the planning process. Strategies used to inform the transportationally underserved involved partnering with existing special needs service providers, sending notices of public involvement opportunities in both English and Spanish to businesses and other sites the underserved might patronize, and holding meetings in ADA accessible, familiar, and non-threatening environments. Service providers, including non-profit neighborhood associations and transportation providers, were recognized for their ability to identify opportunities for residents to express their needs and concerns. Attending meetings of the Low Vision Coalition and integrating their members within the existing MPO committee structure worked to advance to a better understanding of diverse needs. The LACRPC and the ACRTA recognized continuous interaction with these groups as critical to better serve residents' needs in the future.

					20	040 LR	TP D		ISTRATI PUBLIC			T PROCESS														
July	1	2	3 4	5	6	7	8	9 10	11	12	13	14 15	16	17	18 19	20	21	22	23	24	25	26	27	28 2	9 30	0 31
Internal committees																										
DCC																										
CDC																										
CAAC																										
CAC																										
TAC																										
TCC																										
EC																										
Presented at stakeholder meetings												1		1					2		1	2				1
Legal notice requests																										
Legal notice ad in newspaper - TLN																										
Stakeholder surface mail re public mtgs - 21 days																										
Placards re public meetings mailed to sites																										
Placard re public mtgs delivered to Lima Public Library																										
Email stakeholders re public mtgs - 13 days																										
Press release re public meetings																										
Plan at Public Library/Commissioners/LACRTA																										
Plan posted on RPC webpage																										
Press release re comment period																										
Social media re public meetings																										
Website ticker public meeting announcement																										
Homepage announcement re public meetings																										
Community Calendar requests re public meetings																										
August	1	2	3 4	5	6	7	8	9 10	11	12	13	14 15	16	17	18 19	20	21	22	23	24	25	26	27	28 2	9 30	0 31
Internal committees																										
Safety Review Team																										+
DCC																										+
CAAC																										+
CDC																										+
CAC																										
TAC																										+
TCC																										+
EC																										
ACRTA Board Meeting/Approval																										
21 day comment period																										
Public meetings																										
Allen County Fair										1	1 1															
Presented at stakeholder meetings	1		1		1	4	1	1			5	5	1			2	2									
Summary Sheet posted webpage																										
Social media re public meetings										1	1 1															
Submit to ODOT											1 1															
Judinit to ODOT	1								1	i		1		1			ı	I					<u> </u>			
Submit to ODO1	•			t	ask st	art						task dead	line								last day	v of mor	nth			
Submit to ODO1					ask st		tα					task dead		205								y of mor	nth			
Submit to ODO1				t		omplet	te					task dead internal co stakehold	ommitt								weeke					

### SECTION 4 OUTREACH & INVOLVEMENT PROCESS

The MPO followed its Public Participation Plan through numerous venues. Neighborhood groups were targeted and sought for their input and public participation. Major employers and manufacturers as well as cartage companies were incorporated into the process to assess transportation and economic development concerns. Public transit and social service agencies, their drivers and their passengers were requested to participate. Members of environmental groups targeting farmland preservation, water quality and air quality were also target for inclusion.

Representatives of the agriculture industry, affordable housing advocates, public housing tenants, and home builders were introduced to land use issues, including urban sprawl and accessibility to transportation facilities and services. Modeling activities were conducted with the assistance of ODOT's Division of Planning, Modeling and Forecasting Section, then reviewed by the various technical and policy committees of the Planning Commission. Community leaders and development officials debated policies, projects, and the financing of the Plan. Social service providers facilitated the identification and means to address and interact with the transportationally disadvantaged. The MPO targeted the transportationally underserved as well as community development advocates to ensure a wide cross section of the public were engaged in the planning process. The remainder of this Section will describe the relationship between specific committees, area stakeholders, and elements of the planning process, including the extent of public notification.

#### 4.1 Transportation Coordinating Committee

The Transportation Coordinating Committee (TCC) is designated by the State of Ohio as the Metropolitan Planning Organization (MPO) for the Lima Urbanized Area. The Committee is responsible for (1) all area wide transportation planning activities, including programs, services, and plans, (2) the review and approval of the transportation portion of the annual Unified Planning Work Program (UPWP), (3) the review and maintenance of the short-range Transportation Improvement Program (TIP), and (4) the adoption of an updated Long Range Transportation Plan. The Committee also makes policies and final determinations, findings, recommendations, and resolutions necessary to carry out a continuing, cooperative, and comprehensive urban transportation planning process. The composition of the Committee includes representatives of the ACRTA, local public works, and traffic engineering departments, as well as ODOT and local public officials. Committee membership is comprised of no less than fifty-one percent of locally elected public officials. During the 11-month planning period, the TCC met 8 times to consider data analyses, policies, programs and/or projects affecting transportation decisions. The Agency used its newsletter and website (www.lacrpc.com) to provide advance meeting notification. In addition, meeting dates and agendas were sent to all local media, including The Lima News in which meeting notices were printed at the media's discretion.

#### 4.2 Transportation Advisory Committee

The purpose of the Transportation Advisory Committee (TAC) is to provide technical advice on transportation planning projects, plans, and activities to the TCC. The membership of the TAC consists of designated representatives from, but not limited to, agencies and interests such as the Ohio Department of Transportation, Federal Highway Administration, City of Lima and Allen County engineers, the Allen County Regional Transit Authority, railroads, public utilities, economic development interests, and trucking companies. The TAC members offer their broad insights and technical knowledge and experience regarding transportation planning and project impacts. The TAC reviews the procedures undertaken during various phases of traffic

engineering projects, land use analyses, as well as the transportation plan methodology, projections, assumptions, and recommended plans before submission to the TCC. Over the 11-month planning period, the TAC met 8 times to consider data analyses, policies, programs, and/or projects affecting transportation decisions. The Agency used its newsletter and website (<a href="www.lacrpc.com">www.lacrpc.com</a>) to provide advance meeting notification. In addition, meeting dates and agendas were sent to all local media, including <a href="mailto:the Lima News">The Lima News</a> in which meeting notices were printed at the media's discretion.

#### 4.3 Citizens Advisory Committee

Acknowledging the input and valuable insights of the MPO's policy and technical committees, the MPO utilized its Citizens Advisory Committee (CAC) to solicit the broadest spectrum of resident concerns regarding the planning process. The MPO and ACRTA were careful to target various sectors, including representatives from environmental organizations, commercial development, neighborhood and public housing authorities, community action commissions, law enforcement agencies, minority advocacy groups, faith based organizations, and transportation professionals, including school transportation officials, nonprofit social service providers, and local transportation engineering professionals. Committee participants were exposed over the course of Plan development to public comment pertaining to problem identification, data analyses, alternative solutions, and project recommendations. The CAC met 6 times to consider data analyses, policies, programs, and/or projects relevant to the transportation issues over the planning process. The Agency used its newsletter and website (<a href="https://www.lacrpc.com">www.lacrpc.com</a>) to provide advance meeting notification. In addition, meeting dates and agendas were sent to all local media, including <a href="https://rec.iman.neeting.notices">The Lima News</a> in which meeting notices were printed at the media's discretion.

#### 4.4 Outreach Efforts with Other Interested Parties

Illustration E-3 identifies an 11-month planning process and the extent to which various stakeholders participated. During Plan development, focus groups representing diverse segments of the population were identified, queried, educated, and polled regarding their interests. Such focus groups grappled with data analyses and project specifics. The trucking and manufacturing sectors were targeted for their input to address freight movements and safety concerns unique to large transport vehicles. Meetings with local political subdivisions provided elected officials, residents, and the media information regarding traffic problems, project recommendations, and funding issues specific to their individual community interests. The use of focus groups within urban neighborhoods was selected in part because of the ability to support individual participation in familiar group settings. The small group setting allowed for, and encouraged, individual participation in discussion and Plan development. To assure that the needs of the transportationally disadvantaged were considered during plan development, the MPO was careful to identify locations that were served by public transportation and familiar to these specific population groups.

MPO staff met with local stakeholders in small focus group settings more than 40 times to consider data analyses, policies, programs and/or projects during the 24-month planning period. Neighborhood groups were actively encouraged to participate in the planning process. Discussions with LACNIP resulted in increased CAC diversification/participation as well as several neighborhood organizations undertaking data collection activities related to land use, population, and transportation planning. Several neighborhood groups were actively involved in developing land use elements and expressed concerns over inadequate capital investments and available public transportation services in their specific neighborhoods. Meeting dates of the

local political subdivisions and neighborhood associations were sent to <u>The Lima News</u>, in which meetings notices were printed at the discretion of the media.

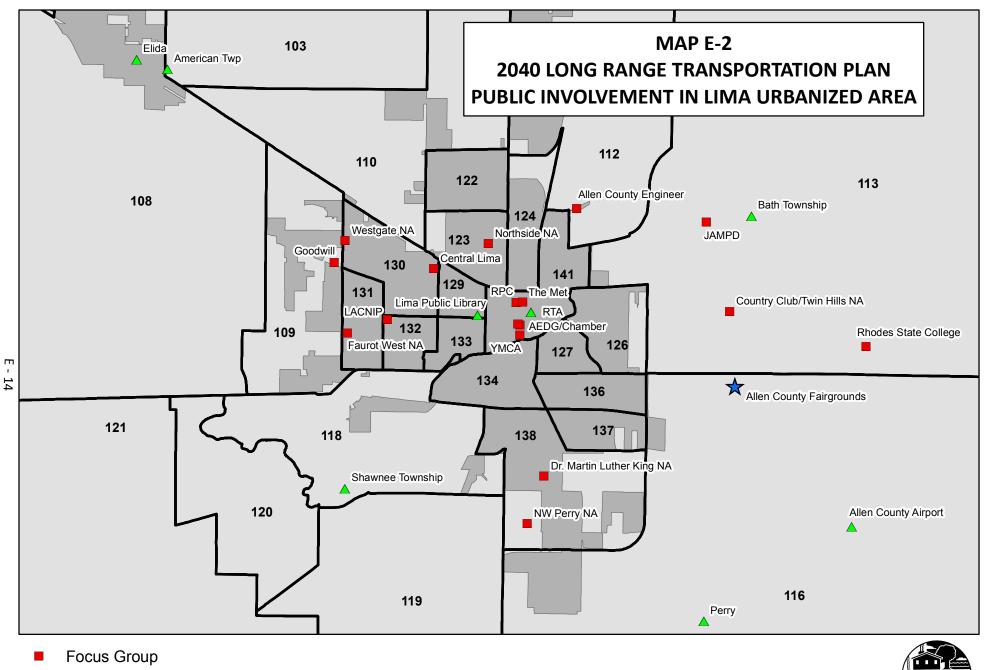
Several maps included in this Section geographically depict public participation efforts. Maps E-2 through E-8 depict the locations of public outreach efforts in the City of Lima and the outlying community. Maps E-4 through E-8 attempt to identify accessibility concerns of the transportationally disadvantaged through the use of residents' socio-economic characteristics residing within the proximity of the outreach locations. Map E-9 depicts active neighborhood associations as related to participation in the planning process. Table E-2 identifies neighborhood demographics and extent of involvement in plan development. Table E-3 identifies census tracts by targeted population concentrations and participation in the public participation process.

# TABLE E-2 NEIGHBORHOOD ASSOCIATIONS INVOLVEMENT IN THE LONG RANGE TRANSPORTATION PLANNING PROCESS BY DEMOGRAPHICS, ACCESSIBILITY & PARTICIPATION

			D	emographi	cs				rea sibility		Participation				
Neighborhood Associations	Total Area	Total Population	Total Households	Total Minority	Pop Under 200% Poverty	HH w/ Elderly Resident	HH w/ Disabled Resident	Fixed Route Services	Demand Response	Land Use Planning	Project Identification	Project Review	Comments		
Country Club Hills	249.6 acres	1,234	387	72 5.80%	138 14.20%	113 29.20%	78 20.20%	100%	100%	<b>√</b>		✓	Suburban neighborhood fully engaged in MPO planning process.		
Dr. Martin Luther King Jr.	515.9 acres	1,544	615	827 53.56%	888 57.5%	155 25.20%	189 30.70%	100%	100%	<b>√</b>	<b>√</b>	✓	Urban mixed use neighborhood completed land use planning process. Further outreach required.		
Northside	1,478. 0 acres	10,686	4,040	2,981 27.90%	6,137 57.60%	785 19.40%	1,216 30.10%	100%	100%	<b>√</b>	<b>√</b>	<b>√</b>	Urban residential neighborhood newly expanded its boundaries reflect mixed use. Further involvement is suspect.		
Northwest Perry	147.2 acres	279	100	168 60.20%	152 54.50%	20 20.00%	25 25.00%	100%	100%	<b>✓</b>	<b>✓</b>	<b>√</b>	Urban residential neighborhood is actively represented on CAC.		
Central Lima	499.2 acres	3,213	1,240	1,353 42.10%	2,120 68.90%	209 16.90%	394 31.80%	100%	100%	<b>√</b>	<b>√</b>	<b>√</b>			
Faurot West	505.6 acres	3,602	1,339	991 27.50%	1,250 35.10%	260 19.40%	320 23.90%	100%	100%			✓			
Westgate	256.0 acres	1,791	846	317 17.70%	755 43.50%	360 42.60%	259 30.60%	100%	100%	<b>√</b>	<b>√</b>	✓	Urban residential neighborhood is actively represented on CAC.		
Total	3,545.2 acres	22,492	8,624	6,624 29.45%	11,435 50.84%	1,929 22.37%	2,473 28.68%	100%	100%				Neighborhood Associations differ in their composition and abilities. The MPO is actively soliciting increased involvement in planning process.		

	PUBLIC F	PARTICIPAT	ION CENSUS	TABLE E- TRACTS & CON		D TARGETED P	OPULATIO	ONS	
Census Tract	Total Population	Percent Over 65	Percent Minority	Percent w/ Ambulatory Difficulty	Percent Below Poverty Level	Percent HH w/ No Vehicle Available	Focus Group Mtgs	Public Mtgs	Open House
Allen County	104,644	15.9	18.5	7.7	16.1	7.5			
101	4,535	20.9	5.6	6.0	5.8	4.5	Х		
102	4,165	16.0	2.0	9.1	9.2	1.2		Х	
103	1,553	18.0	4.6	2.9	5.4	0.0		Х	
106	4,871	15.7	4.8	6.7	14.4	3.0		Х	
108	7,382	22.3	7.3	6.3	2.5	3.9		Х	
109	4,690	16.7	17.4	6.1	14.4	6.6	Х		
110	5,902	16.2	23.8	8.5	21.7	4.8			
112	2,961	8.8	32.8	7.4	14.3	5.7	Х		
113	7,300	19.2	8.1	5.2	9.7	2.6	Х	Х	
114	2,973	18.4	1.3	6.2	8.3	0.4		Х	
115	2,725	11.6	9.7	4.2	10.8	3.8		Х	
116	2,583	20.8	4.2	12.0	9.4	6.8		Х	Х
118	2,524	20.2	16.2	6.2	6.1	0.5		Х	
119	3,000	22.4	8.0	10.8	15.1	7.0			
120	2,373	23.9	5.7	5.4	2.1	1.1			
121	3,511	18.3	14.2	6.1	8.6	1.5			
122	3,652	10.6	36.4	9.8	19.8	10.3			
123	3,808	10.1	19.7	5.7	27.0	6.8	Х		
124	2,571	7.4	24.6	7.1	25.4	13.6			
126	1,892	13.8	22.6	5.2	21.0	7.1			
127	1,860	7.5	40.4	11.6	56.4	24.0			
129	1,534	7.0	38.4	6.8	39.6	22.7		Х	
130	4,346	18.1	22.1	8.7	19.4	9.9	Х		
131	2,302	14.4	23.9	3.0	12.4	3.9	Х		
132	2,065	10.1	38.3	8.8	18.6	10.4	Х		
133	1,344	16.0	50.1	13.0	16.6	14.9			
134	2,411	13.4	40.0	17.1	52.9	33.3			
136	1,029	8.7	48.8	11.8	45.2	13.7			
137	1,143	11.4	65.3	16.8	38.9	29.3			
138	2,871	9.8	56.7	12.9	23.9	19.9	Х		
139	3,362	15.7	3.4	7.8	8.5	4.0	х		
140	3,444	19.2	11.2	5.9	8.3	3.8			
141	1,982	6.6	43.2	12.4	36.3	31.4	х	х	
205*	5,248	15.0	4.2	5.9	5.4	1.2		Х	
13**	3,112	19.0	6.0	10.6	7.0	4.0			

Source: ACS 2016 5-Year Estimate
\*Van Wert County Census Tract
\*\*Hancock County Census Tract



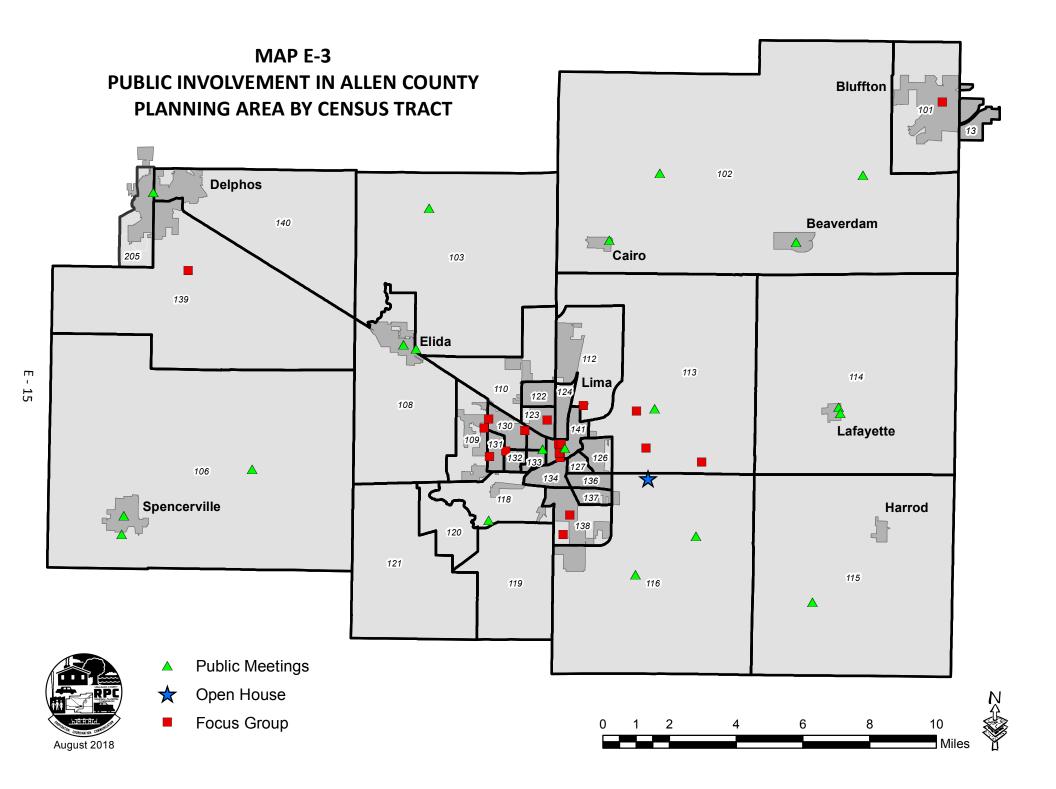
**Public Meetings** 

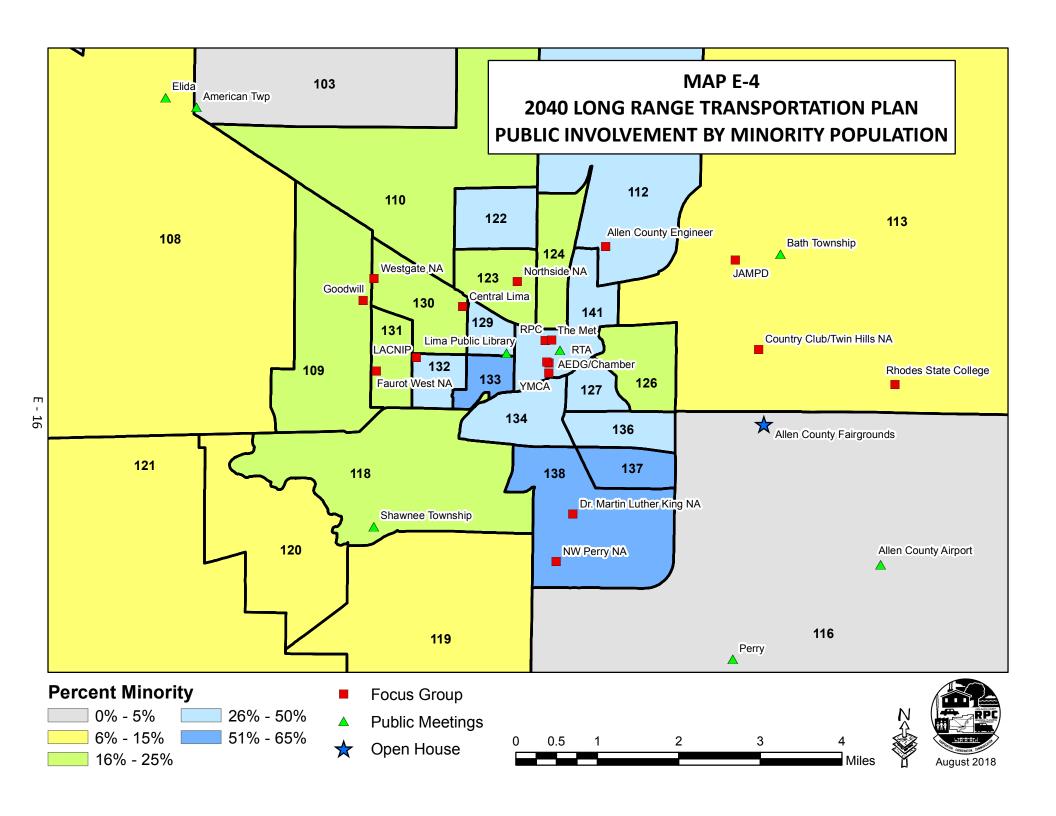
Open House

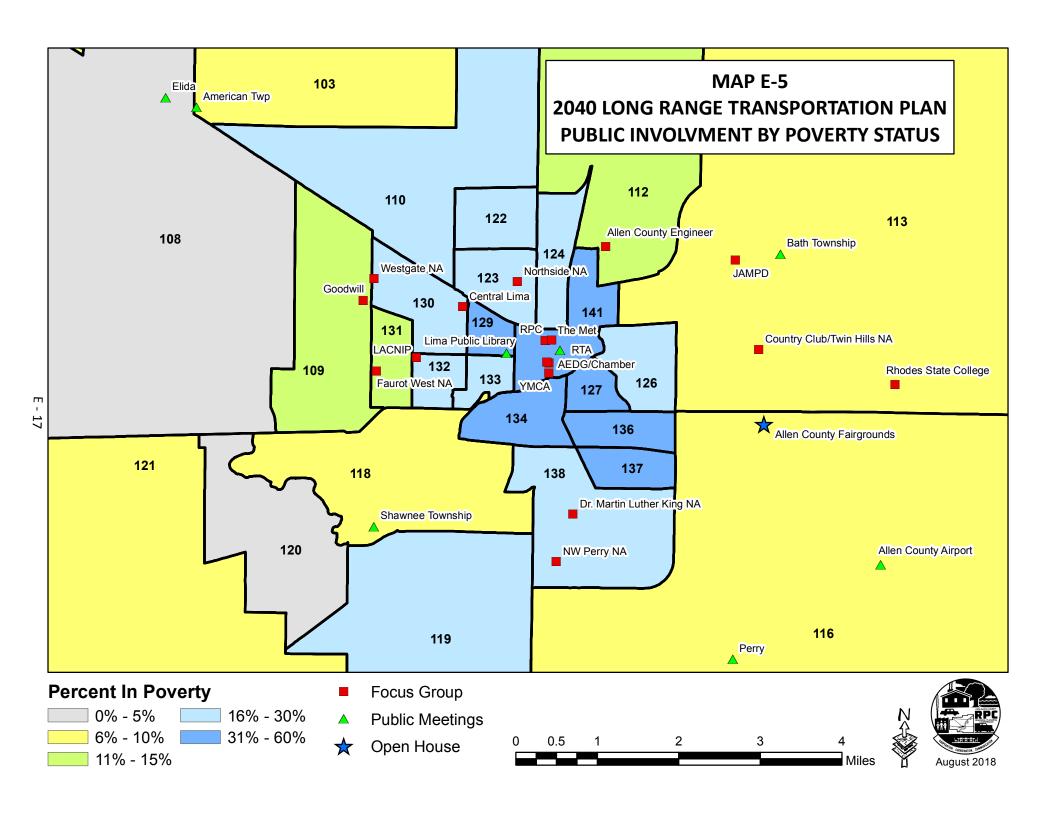


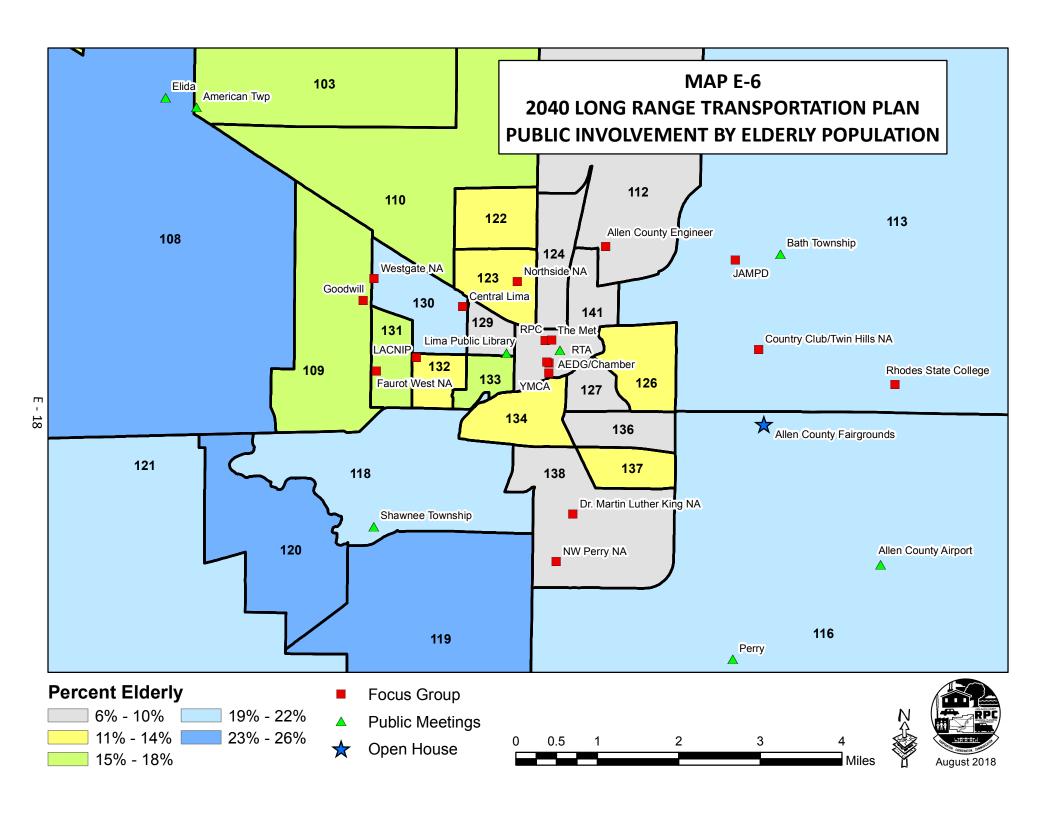


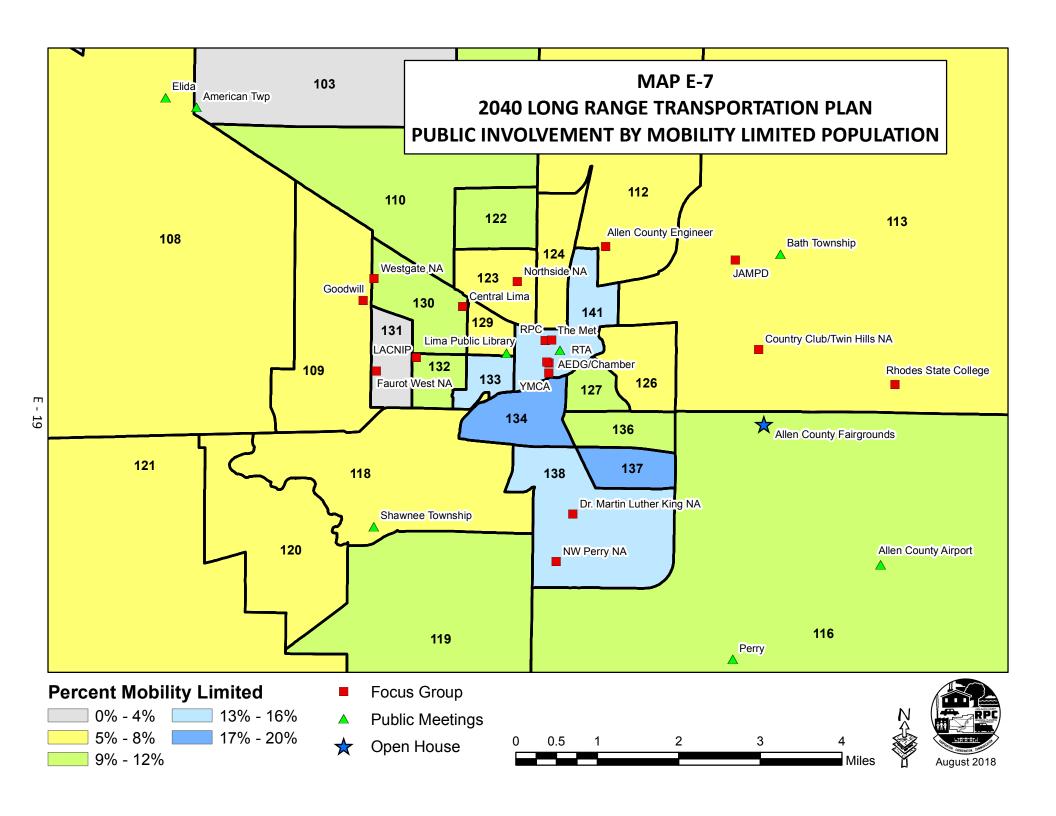


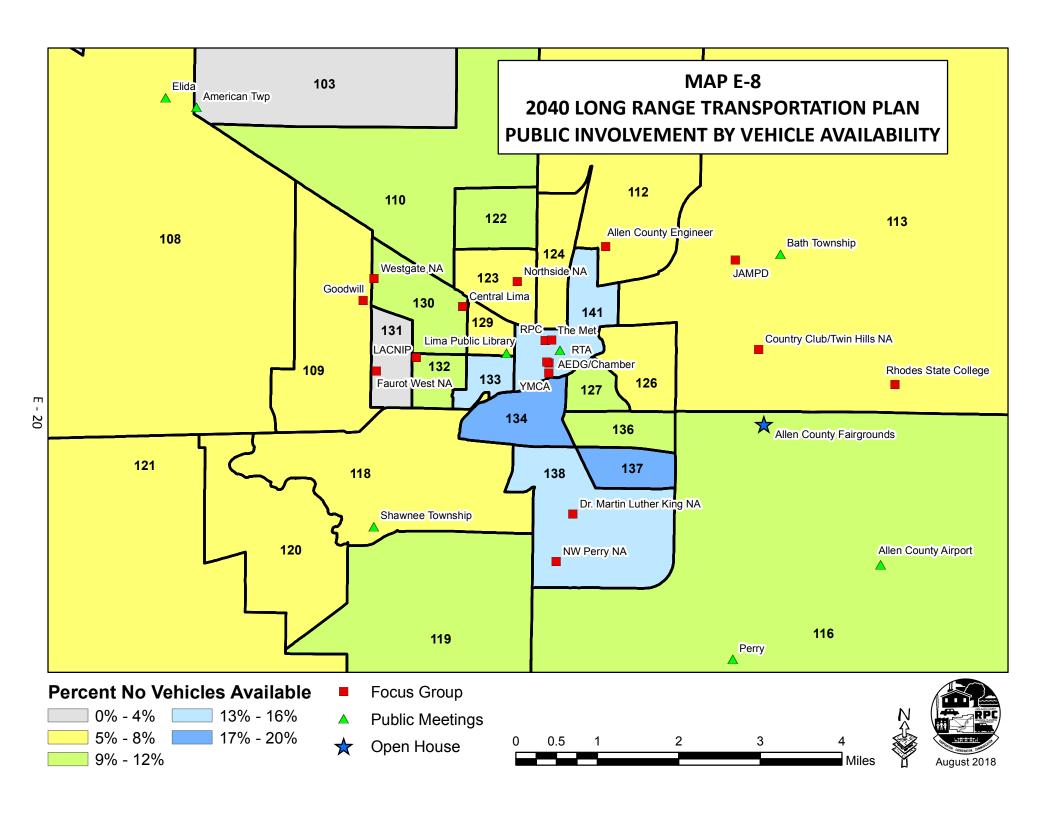




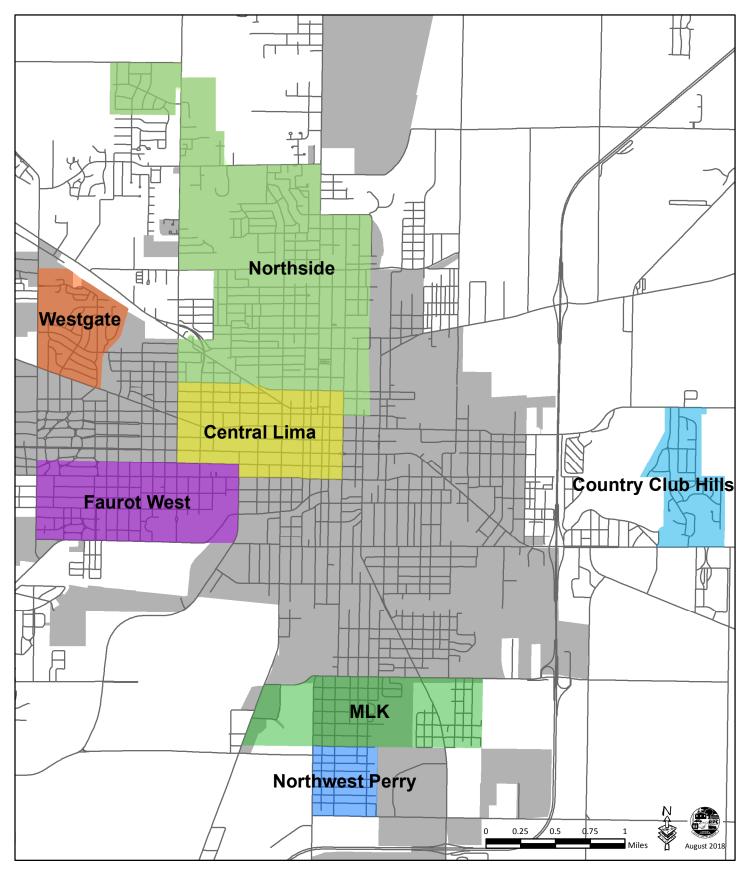








# MAP E-9 NEIGHBORHOOD ASSOCIATIONS INVOLVED IN THE PLANNING PROCESS



### SECTION 5 PUBLIC INVOLVEMENT PROCESS SUMMATION

This document demonstrates the MPO's "explicit consideration and response to public input," as required by 23 CFR 450.212 and 23 CFR 450.316. In the spirit of MAP-21 and the FAST Act, the LACRPC attempted to increase the level of public awareness and public involvement over the course of preparing the 2040 Transportation Plan Update and following the MPO's Public Participation Plan. The MPO successfully identified and solicited those members of the public, typically underserved by the existing transportation facilities and services, employing outreach efforts complete with graphic, linguistic, and geographic techniques. The MPO was only able to complete this task after securing the confidence of those neighborhood associations as well as social service and transportation agencies that service said populations.

The 11-month transportation planning process was facilitated by more than 50 meetings, addressing local conditions and proposed alternatives. When considering the targeted populations within the Allen County planning area, the MPO was successful in placing focus group meetings and public meetings at locations in the residential proximity of these groups. Within the identified minority population, 55.0 percent of the total minority population was located in census tracts where meetings were held. Among the elderly, 67.7 percent resided within census tracts where meetings were held. Among households identified as having no vehicle available, 54.9 percent were exposed to public meetings and/or focus groups. All in all, 67.0 percent of Allen County's total population were located in census tracts where focus groups, public meetings or open houses were located.

The LACRPC targeted geographic areas and sectors of the community for inclusion and ultimately increased participation in the planning process. And, although the extent and degree of participation varied, the process has become stronger and will establish a foundation from which future transportation planning efforts can build. The MPO has incorporated in the document those limited comments received from the public in order to assure the public that its input is valued and considered during the decision making process. This was a policy position taken to guarantee to the public that the time and energy expended in getting involved was meaningful and worthwhile. The LACRPC has incorporated records of its public involvement activities, input, comments, and concerns as well as any document requests for information and responses to comments received during the public involvement process as Attachments to this document.

#### COMMENT SHEET

#### Lima-Allen County Regional Planning Commission DRAFT 2040 Long Range Transportation Plan Update August 9, 2018

Please use this sheet to record your comments regarding the DRAFT 2040 Long Range Transportation Plan Update. If additional space is required, use the reverse side of this sheet.

(updete)
The Draft 2040 LRTP seems well thought-out and comprehensive.
Please accept these comments in support of the plan of the 4 gods
for the plan (1- support economic opportunities; 2- system level
efficiencies + Safety; 3 - protecting natural + built environment; 4-
developing health, liveble communities through equifeble public investments.)
Transportation systems need to support people who need to reach
their everyday destinations such as jobs, school, healthcare
focilities & healthy food recreation outlets lopportunities. Accessibility
is a key factor to assure that everyone in a community can reach
their destinations, including those who do not have access to a
personal vehicle, individuals with disabilities, children, + older adults>
Over
Name: Kothy Luhn Signature: Kothleen a Ruhn Address: Zig E Market St. Lima Date: 8/20/18
Telephone: 419-228-4457
If you have additional accepts

If you have additional questions or comments, the LACRPC office hours and telephone number follows:

Address:

LACRPC, 130 W. North Street, Lima, OH 45801

Office hours:

Monday through Friday; 8:00 a.m. to 5:00 p.m.

Telephone:

419-228-1836 (voice); 419-228-3891 (fax)

Webpage:

www.lacrpc.com

# (continued)

It is important that the transportation plan continue to address I reduce barriers that limit convenient public transportation to Safe, well maintained bike & pedestrian facilities. Vehicular transportation impacts our quality & the health quality of like for residents, which emphasizes the need to continue to Plan for multimodal transportation. I recognize there are public costs to addressing these issues, and yet the cost of not addressing them is even higher.

I appreciate the opportunity to comment. KAE 8/20/18

#### **DRAFT 2040**

### Long Range Transportation Plan Update Public Meeting – August 10, 2018 EVALUATION

Please read each item and circle the number of the response that best describes your opinion. 1=Poor 2=Fair 3=Good 4=Very Good 5=Excellent

Evaluation of Program:				c: )
1. The content of the presentation was easily understood.	1	2	3	4 (5)
2. The meeting was well organized.	1	2	3	4 (5)
3. Handouts provided were easily understood.	1	2	3	4 (5)
4. Visual aids helped to understand the Long Range Plan .	1	2	3	4 (5)
5. There was sufficient time and opportunity for questions and discussion.	1	2	3	4 (5)
6. The room was comfortable.	1	2	3	4 (5)
7. What would have made the information presented at the meeting more easily	unde	rstoc	od an	d useful?
8. Please indicate topics that should be reduced or deleted.				
Comments:				
The again vising forespoint grahe	[]. G]	Ĉa.	uli	
have been lorger for those if us who	As.	_	Di	r 1. Comining
"Mal Visially Mallerged"				
Seest fresentation & fresenter				

### Affidavit of Publication

STATE OF OHIO } COUNTY OF ALLEN }

SS

Melissa Sanchez, being duly sworn, says:

That she is Classified Sales Representative of the LIMA NEWS. a daily newspaper of general circulation, printed and published in LIMA, ALLEN County, OHIO; that the publication, a copy of which is attached hereto, was published in the said newspaper on the following dates:

Jul 20,2018

That said newspaper was regularly issued and circulated on those dates.

SIGNED:

Subscribed to and sworn to me this 20th day of Jul 2018

Debra S. Laman, ALLEN County, OHIO

My commission expires:

06/13/2023

\$ 120.32

DEBRAS, LAMAN Notary Public, State of Ohio My Commission Expires

40010544

90033105 419-228-1836

Lima Allen Co Regional Planning Commission 130 W North St Lima, OH 45801

#### NOTICE OF PUBLIC MEETINGS

#### **DRAFT 2040 LONG RANGE TRANSPORTATION PLAN UPDATE REVIEW & COMMENT**

The Lima-Allen County Regional Planning Commission is requesting public review and comment on the Draft 2040 Long Range Transportation Plan Update. The Plan ensures that transportation needs are identified and resources made available to address future demands to the year 2040 through the development of an intermodal transportation system. Two public meetings are scheduled to review the Plan. The first is scheduled for Thursday, August 9, 2018, 10:00 a.m., at the Allen County Regional Transit Authority (ACRTA), 200 E. High Street, Lima. The second is scheduled for Friday, August 10, 2018, 3:00 p.m., at the Lima Public Library, 650 W. Market Street, Lima. Both the ACRTA and the Lima Public Li brary facilities meet accessibility standards set by the Americans with Disabilities Act. Accommodations for those with special needs are available, if a formal request is made immediately. If you have a special request or other questions regarding the Plan or public meetings, please call the Commission office at 419.228.1836 or email esmith@lacrpc.com.

Legal #396 - July 20, 2018 (1t)

po 1145

RECEIVED JUL 23 2018

Lima-Allen County Regional Planning Commission

# **Proof of Publication**

### THE DELPHOS DAILY HERALD

DELPHOS, OHIO

The State of Ohio, Allen County, ss.

Before me A Notary Public
Lori A. Beining
solemnly sworn, deposed that the annexed advertisement was duly
published in the Delphos Daily Herald once every
seventh day for the space ofone
of July , A.D., 2018, and that the said
Delphos Daily Herald - was at that time a newspaper printed and
published in Allen County and of general circulation in said county.
TM
SI DE LES CONTRACTOR DE LA CONTRACTOR DE L DE LA CONTRACTOR DE LA CO
daia Beining
Sworn to and subscribed before me at Delphos, Ohio, this
18thday of . July, 2018.
Printer's Fee, \$ 79.1080  Affidavit \$ 79.90

RECEIVED

JUL 2 U 2018

#### **AFFIDAVIT**

STATE OF OHIO:

COUNTY OF ALLEN:

CASSANDRA HELMSTETTER, being first duly sworn according to law, states and avers as follows:

Affiant is the publisher of The Journal News and that the attached NOTICE OF PUBLICATION was published in The Journal News, a newspaper of general circulation in the City of Spencerville, County of Allen and State of Ohio in the following issue: 07/19/18 and that the attached newspaper clipping is a true and correct copy of said published notice.

Casseller L. Allette

CASSANDRA HELMSTETTER, Affiant

Sworn to before me and signed in my presence this \_\_\_\_\_\_ day of \_\_\_\_\_\_, 2018.

NOTARY PUBLIC

Office State of the state of th

Jon Platt
Notary Public, State of Ohio
My Commission Expires 8-14-18
Angleica County

### July Activities Continue at Bluffton

session to which anyone is selected by a selection of the main level.

Ongoing Playgroup sessions continue at the library on the main level.

Ongoing Playgroup sessions continue at 10 a.m. on Fridays. Make a playdate and the library will provide the space and toys.

Summer Storytime continues on Mondays at 10 a.m. on Fridays are a friday and the start of the month in which they will have their third bird by an adult who will provide the space and toys.

Strain and toys.

Water older with them. Due to space restrictions, registration is required as serving your death of the library satisfaction is required as serving your and the start of the month in which they will have their third bird by an adult who will provide the space and toys.

Strain and toys.

Water older by an adult who will a to a.m. children and the lower level of the thory of the library for its friday and the start of the month in which they will have their third bird the start of the month in which they will have their third bird the start of the month in which they will have their third bird the start of the month in which they will have their third bird the start of the month in which they will have their third bird the start of the month in which they will have their third bird the start of the month in which they will have their third bird the start of the month in which they will have their third bird the start of the month in which they will have their third bird the start of the month in which they will have their third bird the start of the month in which they will have their third bird the start of the month in which they will have the lover level

Summer Program garact towards children grades K-S and their families. Check out projects and challenges going on during liberary hours as a Coloring Activity and activity and activity and activity and a Coloring Activity and activity and

#### Long Ago

July Activities Continue at Bluffton Public Library

The 'Libraries Rock' Summer Frogram continues for the month of July, Please notice: The month of July, Please notice in the program and provide the program and provide the program as for children are played and the program as for children are register, give us a coll at 19-38-5016, visit of tonyubicilibrary.org, or an induring all party of tonyubicilibrary org, or an induring library of tonyubicilibrary org, or a sought of the program as one is welcome to join. The program is the program as one is welcome to join. The program is the program as one is welcome to join. The program is the

#### Vacation Bible School at Trinity Lutheran in Jenera

Join us from Sunday, July 22nd through Thursday, July 22nd through Thursday, July 22nd 20th from 6-8:00 p.m. ellergies will be accommodated. Please be School, 105 Allen sure to let us know Street, Jenera, for our awesome Vacation Bible School. The theme is "Splash Canyont God's "Splash Canyont God's "Splash Canyont God's Ride." Have a blast as we enjoy learning about how God guides and sustains us with His almight y love through life's rough waters and

#### Community Calendar July 19 - July 25

Thursday July 19
Community Meal, Bluffton Senior Citizens
Center, 6PM
Cancer Support Group, Maple Creat, 3PM
Orange Township Trustees, Township Meeting
Hall, 7:30PM
Cory-Rawson Board of Education, Community
Room, 7PM
Bowling at Bluffton Bowling Alley, Bluffton
Senior Citizens Center 9:30AM

iom, 7mg at Bluffton Bowling Alley, Bluffton Bowling at Bluffton Bowling Alley, Bluffton nior Citizens Center, 9:30AM Lip Sync Battles, Bluffton Public Library, 2PM Scifi/Fantasy Writer's Group, Bluffton Public

Library, 6PM BFR, Level 1 Water Exercises, Maple Crest, 9:30AM

BFR, Level 2 Water Exercises, Maple Crest, 8:30AM TBC, BFR, 7:30AM

Friday, July 20
Playgroup, Bhuffon Public Library, 10AM
S.T.E.A.M. Friday Coloring Activity, Bhuffon
Public Library
Insects and Invertebrates, Toledo Zoo, K-2,
Bluffton Public Library, 1PM
Zoo Careers, 3-12, Bluffton Public Library,
2PM
BFR, HIT, 5:45AM, 6PM
TBC, BFR, 7:30AM
Silver Sneakers, BFR, 9:45AM
All Star Aerobics, BFR, 8:30AM

Saturday, July 21 Farmers' Market, Citizens National Bank Parking Lot, 8:30-Noon Swiss Homestead Open House, 1-5PM Family Yoga, Joy Stemen, Bluffton Public Library, 10AM Rawson Proud Festival

Sunday, July 22

Monday, July 23

AA, English Lutheran Church, 7:30PM
Town Council, Town Hall, 7PM
Toenail Clinic, Bluffton Senior Citizens
Center, 10AM
Western Square Dance, Bluffton Senior
Citizens Center, 6:30PM
Watercolor Workshop, Bluffton Public Library,
6PM

Gluten Free/Food Allergy Group, Blufften Public Library, 6:30PM Summer Storytime, Blufften Public Library, 6:30PM

6:30PM BFR, Level 1 Water Exercises, Maple Crest.

9:30AM

30AM BFR, Aqua Zumba, 5:45PM BFR, HIIT, 5:45AM, 6PM TBC, BFR, 7:30AM Silver Sneakers, BFR, 9:45AM All Star Aerobics, BFR, 8:30AM

Tuesday, July 24
Boy Scouts, Sportsman's Depot, 7PM
TOPS/KOPS, St. John UCC, 5:30/6:30PM
Richland Township Trustees, Township
Garage, 8PM
Swiss Community Historical Society, 7PM
Summer Storytime, Bluffton Public Library,

Dulcimers at the Library, Bluffton Public

Dulcimers at the Library, Biufiton Public Library, 1PM Sock Puppet Karsoke, K-5, Bluffton Public Library, 1PM Rain Gardens and Rock Gardens, Bluffton Public Library, 6PM Dance, Bluffton Senior Citizens Center, 6PM Line Dance Class, Bluffton Senior Citizens Center, 3PM

BFR, Level 1 Water Exercises, Maple Crest, 9:30AM

BFR, Level 2 Water Exercises, Maple Crest, 8:30AM BFR, TBC, 7:30AM

Wednesday, July 25 Reptiles, Johnny Appleseed Nature Bus at Buckeye Park Pavilion, 10AM Scam Talk, Bluffton Senior Citizens Center, 2:30PM BFR, HIIT, 5:45AM, 6PM TBC, BFR, 7:30AM

Silver Sneakers, BFR, 9:45AM All Star Aerobics, BFR, 8:30AM

Contact BFR at 419-358-4150 for children's programming.

### NOTICE OF PUBLIC MEETINGS DRAFT 2040 LONG RANGE TRANSPORTATION PLAN UPDATE REVIEW & COMMENT

The Lima-Allen County Regional Planning Commission is requesting public review and comment on the Draft 2040 Long Range Transportation Plan Update. The Plan ensures that transportation, needs are Identified and resources made available to address future demands to the year 2040 through the development of an intermodal transportation system. Two public meetings are rescheduled to review the Plan. The first is scheduled for Thursday, August 9, 2018, 10:00 a.m., at the Allen County Regional Transt Authority (ACRTA), 200 E. High Street, Lima. The second is scheduled for Friday, August 19, 2018, 3:00 p.m., at the Lima Public Library, 650 W. Market Street, Lima. Both the ACRTA and the Lima Public Library facilities meet accessibility standards set by the Americans with Disabilities Act. Accommodations for those with special needs are available, if a formal request is made Immediately. If you have a special request or other questions regarding the Plan or public meetings, please call the Commission office at 419.228.1636 or email esmith@lacrpc.com.